# Clark County, Ohio - Property Record Card Parcel: 3400700024101027 Card: 1

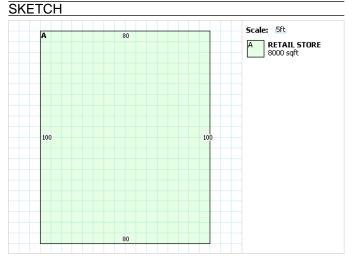
Owner Address Tax/School District Land Use Class Legal Description

FLANNERY MARLIN W & JENNIE JO, 2107 E HOME RD SPRINGFIELD 45503 340 / SPRINGFIELD CSD (420) SMALL (< 10,000SF) DETACH RETAIL COMMERCIAL

BALDWINS SUBD PTS EA PT N W QR ( CITY ESMT .02 A) 7-10







COMMERCIAL	
Improvement Name	T & M POOLS&SPAS TAN LINES SAL
Description	RETAIL SINGLE OCCUP
Year Built	1997
Number of Units	280
Identical Units	
Building Number	1
Card	1

## **COMMERCIAL FEATURES**

LAND						VAL	UATION			
Code	Frontage	Depth	Acreage	SqFt	Value			Appraised	A	ssessed
6	0	0	3.1	N/A	\$270,070.	Land	Value	\$270,070.00	\$9	4,520.00
9	0	0	0.05	N/A	\$0.00	Build	ing Value	\$649,180.00	\$2	27,210.00
						Total	Value	\$919,250.00	\$3	21,730.00
						CAU	V Value		\$0.00	
						Taxa	ble Value	\$	321,730.00	
						Net A	Innual Tax	5	\$23,129.78	
COMM	ERCIAL (	CONSTR	UCTION			IMP	ROVEMENTS			
Section N	No. De	scription	Dimensio	ons	Value	Card	Description	Year Built	Dimensions	Value
1	RE	TAIL STOP	RE		\$239,270.00	1	CI1 - ASPHALT	1997	19000	\$12,960.00
						1	CLF - CHAIN	2002	6x800	\$4,990.00



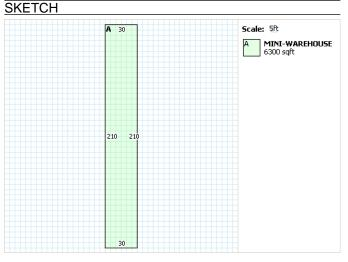
# Clark County, Ohio - Property Record Card Parcel: 3400700024101027 Card: 2

Owner Address Tax/School District Land Use Class Legal Description

FLANNERY MARLIN W & JENNIE JO, 2107 E HOME RD SPRINGFIELD 45503 340 / SPRINGFIELD CSD (420) SMALL (< 10,000SF) DETACH RETAIL COMMERCIAL BALDWINS SUBD PTS EA PT N W QR ( CITY ESMT .02 A) 7-10

MAP





COMMERCIAL	
Improvement Name	T & M INC / MARLIN FLANNERY
Description	MINI WAREHOUSE
Year Built	2002
Number of Units	
Identical Units	
Building Number	1
Card	2

## **COMMERCIAL FEATURES**

LAND						VAL	UATION			
Code	Frontage	Depth	Acreage	SqFt	Value			Appraised	A	ssessed
6	0	0	3.1	N/A	\$270,070.	Land	Value	\$270,070.00	\$9	4,520.00
9	0	0	0.05	N/A	\$0.00	Buildi	ng Value	\$649,180.00	\$2	27,210.00
						Total	Value	\$919,250.00	\$3	21,730.00
		CAUV Value		\$0.00						
						Taxal	ole Value	\$	321,730.00	
						Net A	nnual Tax	5	\$23,129.78	
COMM	IERCIAL C	ONSTR	UCTION			IMP	ROVEMENTS			
Section I	No. Des	cription	Dimensic	ons	Value	Card	Description	Year Built	Dimensions	Value
1	MIN	11-			\$76,410.00	2	Cl2 -	2002	1160	\$2,610.00

SALES			
Date	Buyer	Seller	Price Validity
4/11/1997	FLANNERY MARLIN W & JENNIE JO	LAMPE KARI W & JEANNE A	\$85,000.00
8/19/1994			\$0.00

## Clark County, Ohio - Property Record Card Parcel: 3400700024101027 Card: 3

Owner Address Tax/School District Land Use Class Legal Description

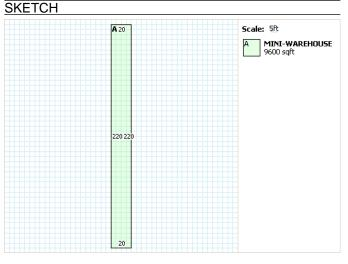
FLANNERY MARLIN W & JENNIE JO, 2107 E HOME RD SPRINGFIELD 45503 340 / SPRINGFIELD CSD (420) SMALL (< 10,000SF) DETACH RETAIL COMMERCIAL

MAP

BALDWINS SUBD PTS EA PT N W QR ( CITY ESMT .02 A) 7-10







COMMERCIAL	
Improvement Name	T & M INC / MARLIN FLANNERY
Description	MINI WAREHOUSE

Description	MINI WAREHOUSE
Year Built	2006
Number of Units	
Identical Units	
Building Number	
Card	3

## **COMMERCIAL FEATURES**

LAND						VALUATION		
Code	Frontage	Depth	Acreage	SqFt	Value		Appraised	Assessed
6	0	0	3.1	N/A	\$270,070.	Land Value	\$270,070.00	\$94,520.00
9	0	0	0.05	N/A	\$0.00	Building Value	\$649,180.00	\$227,210.00
						Total Value	\$919,250.00	\$321,730.00
						CAUV Value	\$0	.00
						Taxable Value	\$321,	730.00
						Net Annual Tax	\$23,1	29.78
COMM	ERCIAL C	ONSTR	UCTION			<b>IMPROVEMENTS</b>		
Section I	No. Des	cription	Dimensio	ons	Value			
1	MIN	11-	20 480		\$145,390.00			

SALES

Date Buyer 4/11/1997 FLANNERY MARLIN W & JENNIE JO 8/19/1994

Seller

LAMPE KARI W & JEANNE A

Price Validity \$85,000.00 \$0.00


# Clark County, Ohio - Property Record Card Parcel: 3400700024101027 Card: 4

Owner Address Tax/School District Land Use Class Legal Description

FLANNERY MARLIN W & JENNIE JO, 2107 E HOME RD SPRINGFIELD 45503 340 / SPRINGFIELD CSD (420) SMALL (< 10,000SF) DETACH RETAIL COMMERCIAL BALDWINS SUBD PTS EA PT N W QR ( CITY ESMT .02 A) 7-10

MAP





## COMMERCIAL

Improvement Name	T & M INC / MARLIN FLANNERY
Description	MINI WAREHOUSE
Year Built	2006
Number of Units	
Identical Units	
Building Number	
Card	4

### **COMMERCIAL FEATURES**

LAND						VALUATION		
Code	Frontage	Depth	Acreage	SqFt	Value		Appraised	Assessed
6	0	0	3.1	N/A	\$270,070.	Land Value	\$270,070.00	\$94,520.00
9	0	0	0.05	N/A	\$0.00	Building Value	\$649,180.00	\$227,210.00
						Total Value	\$919,250.00	\$321,730.00
						CAUV Value	\$0	.00
						Taxable Value	\$321,	730.00
						Net Annual Tax	\$23,1	29.78
COMM	IERCIAL C	ONSTR	UCTION			<b>IMPROVEMENTS</b>		
Section I	No. Des	scription	Dimensio	ons	Value			
1	MIN	11-	30 210		\$91.140.00			

### SALES

Date Buyer 4/11/1997 FLANNERY MARLIN W & JENNIE JO 8/19/1994

Seller

LAMPE KARI W & JEANNE A

Validity Price \$85,000.00 \$0.00

